

#### **Pinellas County**

#### Staff Report

File #: 23-1047A, Version: 1 Agenda Date: 8/1/2023

#### Subject:

Case No. CW 23-07 - Pinellas County

Countywide Plan Map amendment from Employment, Target Employment Center and No Designation to Public/Semi-Public and Target Employment Center, regarding 18.5 acres more or less, located at 13690 Stoneybrook Drive.

#### **Recommended Action:**

Sitting as the Countywide Planning Authority, adopt an ordinance approving Case No. CW 23-07, a proposal by Pinellas County to amend the Countywide Plan Map from Employment, Target Employment Center and No Designation to Public/Semi-Public and Target Employment Center, regarding 18.5 acres more or less, located at 13690 Stoneybrook Drive.

- Airports receiving development grants from the Federal Aviation Administration and Florida Department of Transportation are required to conduct periodic updates of their planning documents. In 2017, airport management and the Pinellas County Board of County Commissioners began the process of developing a new master plan for the St. Pete-Clearwater International Airport (PIE). The new master plan was adopted by the Board of County Commissioners in 2020 with the approval of Resolution 20-162.
- To ensure that PIE can adequately accommodate the demand expected during the 20-year planning period, the master plan identified several improvements that are necessary to maintain a safe and efficient facility and maximize the airport's flexibility to respond to future development opportunities.
- One of those proposed improvements is the construction of a partial parallel taxiway southeast
  of Runway 4-22. To begin the process of advancing this improvement, Pinellas County is
  seeking a future land use map amendment on an 18.5-acre portion of the 126.9-acre former
  Airco property.

#### Strategic Plan:

Foster Continual Economic Growth and Vitality

4.3 Catalyze redevelopment through planning and regulatory programs

#### Summary:

Forward Pinellas, in its role as the Pinellas Planning Council, voted x-x to recommend approval of the proposal. The Planners Advisory Committee recommended approval of this case by a vote of 11-0.

The Board of County Commissioners, at its June 13, 2023 meeting, adopted the related Case No. FLU-23-02 by an ordinance approving a change in land use from Employment to Transportation/Utility.

#### **Background Information:**

Forward Pinellas documentation is attached.

File #: 23-1047A, Version: 1 Agenda Date: 8/1/2023

#### Fiscal Impact:

N/A

#### **Staff Member Responsible:**

Rodney Chatman, Planning Division Manager, Forward Pinellas

#### **Partners:**

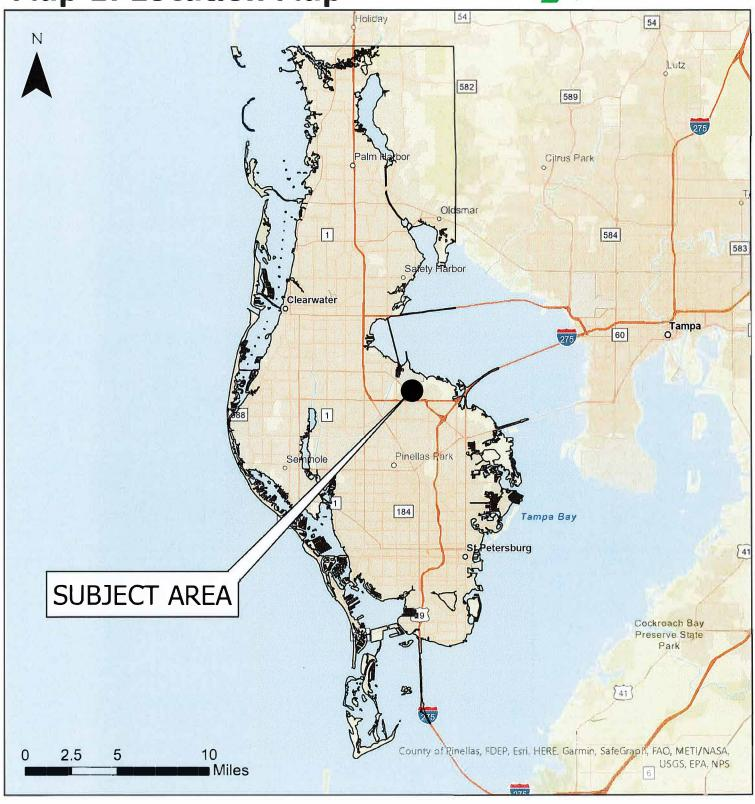
N/A

#### **Attachments:**

Ordinance
Case Maps
Forward Pinellas Staff Analysis
Draft PAC Minutes
Support Documents
Presentation/Site Visit Photos
Affidavit of Publication

# Case CW23-07 Map 1: Location Map



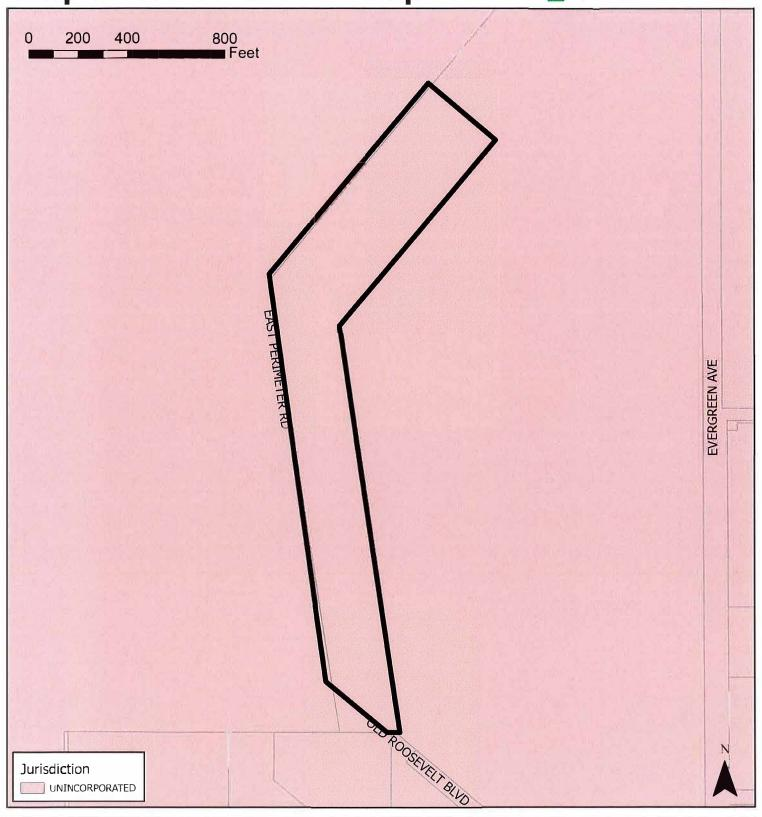


JURISDICTION: Pinellas County AREA: 18.5 acres m.o.l.

FROM: Employment, Target Employment Center and No Designation

# Case CW23-07 Map 2: Jurisdictional Map



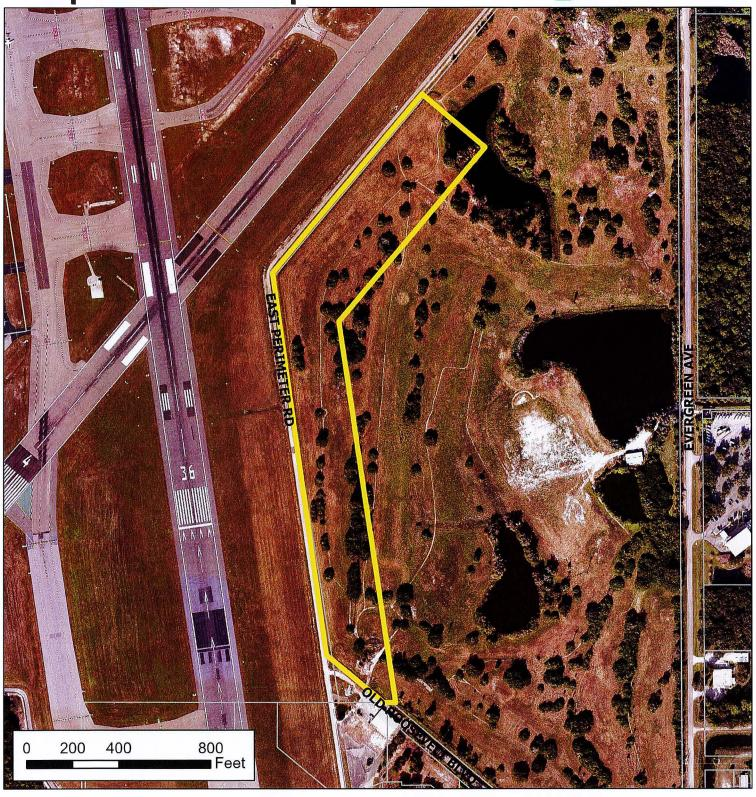


JURISDICTION: Pinellas County AREA: 18.5 acres m.o.l.

FROM: Employment, Target Employment Center and No Designation

# Case CW23-07 Map 3: Aerial Map





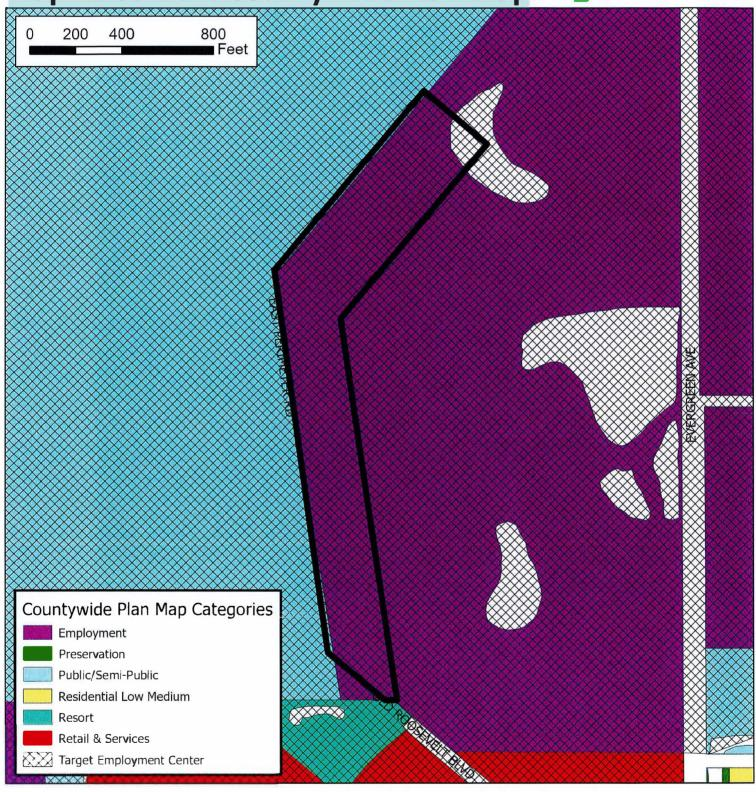
JURISDICTION: Pinellas County AREA: 18.5 acres m.o.l.

FROM: Employment, Target Employment Center and No Designation



### Case CW23-07 Map 4: Current Countywide Plan Map





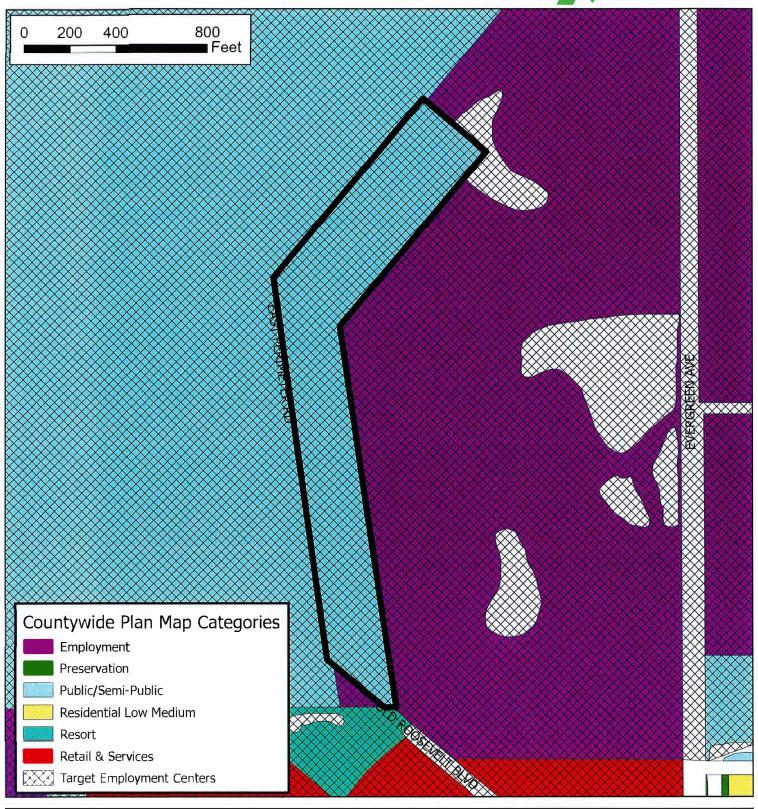
JURISDICTION: Pinellas County AREA: 18.5 acres m.o.l.

FROM: Employment, Target Employment Center and No Designation



### **Case CW23-07** Map 5: Proposed Countywide Plan Map PINELLAS





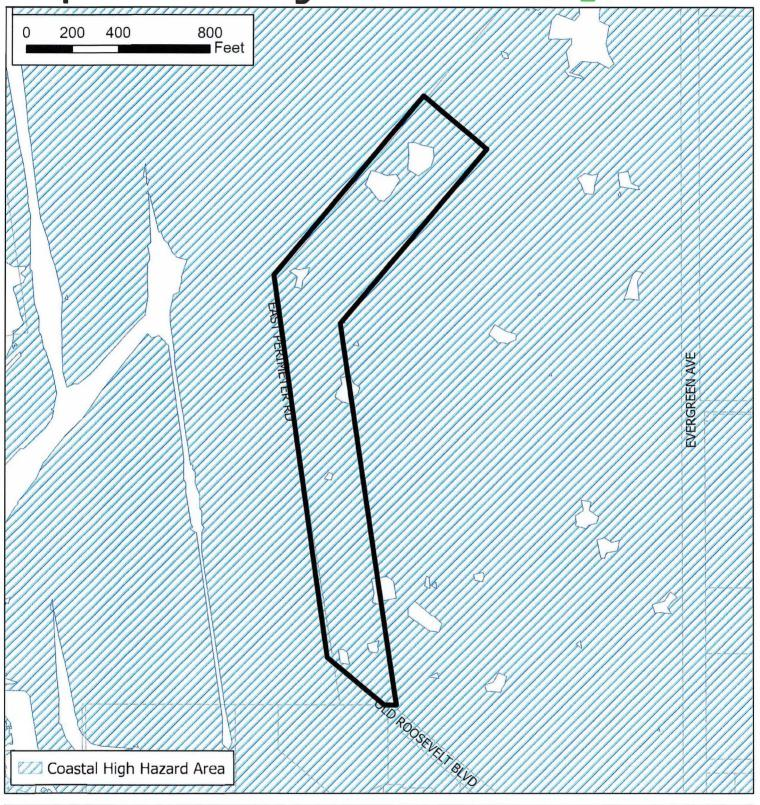
**JURISDICTION: Pinellas County** AREA: 18.5 acres m.o.l.

FROM: Employment, Target Employment Center and No Designation



### **Case CW23-07** Map 6: Coastal High Hazard Area FORWARD PINELLAS





**JURISDICTION: Pinellas County** AREA: 18.5 acres m.o.l.

FROM: Employment, Target Employment Center and No Designation





Return to: Forward Pinellas 310 Court Street, 2<sup>nd</sup> Floor Clearwater, FL 33756 Telephone: 727.464.8250 Email: info@forwardpinellas.org

### **Countywide Plan Map Amendment Application**

Name(s): Address: 14700 Terminal Blvd., Suite 221, Clearwater, FL 33762 Phone: 727-453-7800 info@fly2pie.com  Agent Contact Information (if applicable) Name(s): Address: Scott Yarley, PE (Airport Engineer) Address: 14700 Terminal Blvd., Suite 221, Clearwater, FL 33762 Phone: 727-453-7830 E-Mail Address: syarley@fly2pie.com	Requesting Local Government:	: Pinellas County						
Phone: 727-464-5638 E-Mail Address: sswearengen@pinellas.gov Local Government Case #: FLU-23-02 Local Government Ordinance #: 23-7  Property Owner Contact Information Name(s): St. Pete - Clearwater International Airport Address: 14700 Terminal Blvd., Suite 221, Clearwater, FL 33762 Phone: 727-453-7800 E-Mail Address: info@fly2pie.com  Agent Contact Information (if applicable) Name(s): Scott Yarley, PE (Airport Engineer) Address: 14700 Terminal Blvd., Suite 221, Clearwater, FL 33762 Phone: 727-453-7830 E-Mail Address: syarley@fly2pie.com  Characteristics of the Subject Property Site Address(s): 13690 Stoneybrook Drive in unincorporated Largo Total Acreage of the Amendment Area: 18.5 AC Existing Use(s): vacant new airport taxiway to provide access to future aviation uses Parcel Identification #: part of 34/29/16/00110/000/0023  See attached C What is the adjacent roadway's Level of Service (LOS) grade? Is the Amendment Area located  C Castal High Hazard Area Redevelopment Area	Local Government Contact:	Scott Swearengen						
E-Mail Address: sswearengen@pinellas.gov Local Government Case #: FLU-23-02 Local Government Ordinance #: 23-7  Property Owner Contact Information Name(s): St. Pete - Clearwater International Airport Address: 14700 Terminal Blvd., Suite 221, Clearwater, FL 33762 Phone: 727-453-7800 E-Mail Address: info@fly2pie.com  Agent Contact Information (if applicable) Name(s): Scott Yarley, PE (Airport Engineer) Address: 14700 Terminal Blvd., Suite 221, Clearwater, FL 33762 Phone: 727-453-7830 E-Mail Address: syarley@fly2pie.com  Characteristics of the Subject Property Site Address(s): 13690 Stoneybrook Drive in unincorporated Largo Total Acreage of the Amendment Area: 18.5 AC Existing Use(s): vacant Proposed Use(s): vacant Proposed Use(s): new airport taxiway to provide access to future aviation uses Parcel Identification #: part of 34/29/16/00110/000/0023 See attached C What is the adjacent roadway's Level of Service (LOS) grade? Is the Amendment Area located C Castal High Hazard Area Redevelopment Area	Address:	310 Court Street, 1st Floor, Clearwater, 33756						
Local Government Case # FLU-23-02 Local Government Ordinance #: 23-7  Property Owner Contact Information Name(s): St. Pete - Clearwater International Airport Address: 14700 Terminal Blvd., Suite 221, Clearwater, FL 33762 Phone: 727-453-7800 E-Mail Address: info@fly2pie.com  Agent Contact Information (if applicable) Name(s): Scott Yarley, PE (Airport Engineer) Address: 14700 Terminal Blvd., Suite 221, Clearwater, FL 33762 Phone: 727-453-7830 E-Mail Address: syarley@fly2pie.com  Characteristics of the Subject Property Site Address(s): 13690 Stoneybrook Drive in unincorporated Largo Total Acreage of the Amendment Area: 18.5 AC Existing Use(s): vacant Proposed Use(s): part of 34/29/16/00110/000/0023 Parcel Identification #: part of 34/29/16/00110/000/0023 See attached C  C Castal High Hazard Area Redevelopment Area  Redevelopment Area  Redevelopment Area	Phone:	727-464-5638						
Property Owner Contact Information  Name(s): Address: 14700 Terminal Blvd., Suite 221, Clearwater, FL 33762 Phone: 727-453-7800 E-Mail Address: info@fly2pie.com  Agent Contact Information (if applicable) Name(s): Address: 14700 Terminal Blvd., Suite 221, Clearwater, FL 33762 Phone: 727-453-7830 Scott Yarley, PE (Airport Engineer) Address: 14700 Terminal Blvd., Suite 221, Clearwater, FL 33762 Phone: 727-453-7830 E-Mail Address: syarley@fly2pie.com  Characteristics of the Subject Property Site Address(s): 13690 Stoneybrook Drive in unincorporated Largo Total Acreage of the Amendment Area: Existing Use(s): vacant rew airport taxiway to provide access to future aviation uses Parcel Identification #: Legal Description of the Amendment Area: What is the adjacent roadway's Level of Service (LOS) grade? Is the Amendment Area located  Coastal High Hazard Area  Redevelopment Area	E-Mail Address:	sswearengen@pinellas.gov						
Property Owner Contact Information  Name(s): St. Pete - Clearwater International Airport Address: 14700 Terminal Blvd., Suite 221, Clearwater, FL 33762 Phone: 727-453-7800  E-Mail Address: info@fly2pie.com  Agent Contact Information (if applicable)  Name(s): Scott Yarley, PE (Airport Engineer) Address: 14700 Terminal Blvd., Suite 221, Clearwater, FL 33762 Phone: 727-453-7830  E-Mail Address: syarley@fly2pie.com  Characteristics of the Subject Property Site Address(s): 13690 Stoneybrook Drive in unincorporated Largo Total Acreage of the Amendment Area: 18.5 AC  Existing Use(s): vacant Proposed Use(s): new airport taxiway to provide access to future aviation uses Parcel Identification #: part of 34/29/16/00110/000/0023  See attached  C See attached  C Coastal High Hazard Area Redevelopment Area  Redevelopment Area	Local Government Case #:	FLU-23-02						
Name(s): Address: Address: Address: Phone: F-Mail Address:  Agent Contact Information (if applicable)  Name(s): Address:  Agent Contact Information (if applicable)  Name(s): Address: B-Mail Address: Address(s): Address: Address(s): Address: Address(s):	Local Government Ordinance #:	23-7						
Address: 14700 Terminal Blvd., Suite 221, Clearwater, FL 33762 Phone: 727-453-7800  E-Mail Address: info@fly2pie.com  Agent Contact Information (if applicable)  Name(s): Scott Yarley, PE (Airport Engineer) Address: 14700 Terminal Blvd., Suite 221, Clearwater, FL 33762 Phone: 727-453-7830  E-Mail Address: syarley@fly2pie.com  Characteristics of the Subject Property Site Address(s): 13690 Stoneybrook Drive in unincorporated Largo Total Acreage of the Amendment Area: 18.5 AC  Existing Use(s): vacant Proposed Use(s): new airport taxiway to provide access to future aviation uses Parcel Identification #: part of 34/29/16/00110/000/0023  See attached What is the adjacent roadway's Level of Service (LOS) grade? Is the Amendment Area located  Coastal High Hazard Area Redevelopment Area	Property Owner Contact Info	ormation						
Address: 14700 Terminal Blvd., Suite 221, Clearwater, FL 33762 Phone: 727-453-7800  E-Mail Address: info@fly2pie.com  Agent Contact Information (if applicable)  Name(s): Scott Yarley, PE (Airport Engineer)  Address: 14700 Terminal Blvd., Suite 221, Clearwater, FL 33762  Phone: 727-453-7830  E-Mail Address: syarley@fly2pie.com  Characteristics of the Subject Property  Site Address(s): 13690 Stoneybrook Drive in unincorporated Largo  Total Acreage of the Amendment Area: 18.5 AC  Existing Use(s): vacant new airport taxiway to provide access to future aviation uses  Parcel Identification #: part of 34/29/16/00110/000/0023  See attached  What is the adjacent roadway's Level of Service (LOS) grade?  Is the Amendment Area located  Castal High Hazard Area Redevelopment Area	Name(s):							
Phone: 727-453-7800  E-Mail Address: info@fly2pie.com  Agent Contact Information (if applicable)  Name(s): Scott Yarley, PE (Airport Engineer)  Address: 14700 Terminal Blvd., Suite 221, Clearwater, FL 33762  Phone: 727-453-7830  E-Mail Address: syarley@fly2pie.com  Characteristics of the Subject Property  Site Address(s): 13690 Stoneybrook Drive in unincorporated Largo  Total Acreage of the Amendment Area: 18.5 AC  Existing Use(s): vacant new airport taxiway to provide access to future aviation uses  Parcel Identification #: part of 34/29/16/00110/000/0023  Legal Description of the Amendment Area: See attached  What is the adjacent roadway's Level of Service (LOS) grade?  Is the Amendment Area located  Coastal High Hazard Area Redevelopment Area								
Agent Contact Information (if applicable)  Name(s): Address: 14700 Terminal Blvd., Suite 221, Clearwater, FL 33762  Phone: 727-453-7830  E-Mail Address: syarley@fly2pie.com  Characteristics of the Subject Property Site Address(s): 13690 Stoneybrook Drive in unincorporated Largo  Total Acreage of the Amendment Area: Existing Use(s): vacant Proposed Use(s): vacant new airport taxiway to provide access to future aviation uses Parcel Identification #: Legal Description of the Amendment Area: What is the adjacent roadway's Level of Service (LOS) grade?  Is the Amendment Area located  Celegal Description of the Amendment Area: Coastal High Hazard Area  Redevelopment Area	Phone:							
Agent Contact Information (if applicable)  Name(s): Scott Yarley, PE (Airport Engineer)  Address: 14700 Terminal Blvd., Suite 221, Clearwater, FL 33762  Phone: 727-453-7830  E-Mail Address: syarley@fly2pie.com  Characteristics of the Subject Property  Site Address(s): 13690 Stoneybrook Drive in unincorporated Largo  Total Acreage of the Amendment Area: 18.5 AC  Existing Use(s): vacant  Proposed Use(s): new airport taxiway to provide access to future aviation uses  Parcel Identification #: part of 34/29/16/00110/000/0023  Legal Description of the Amendment Area:  What is the adjacent roadway's Level of Service (LOS) grade?  Is the Amendment Area located  Coastal High Hazard Area Redevelopment Area	E-Mail Address:	info@flv2pie.com						
Characteristics of the Subject Property  Site Address(s): 13690 Stoneybrook Drive in unincorporated Largo  Total Acreage of the Amendment Area: 18.5 AC  Existing Use(s): vacant  Proposed Use(s): new airport taxiway to provide access to future aviation uses  Parcel Identification #: part of 34/29/16/00110/000/0023  Legal Description of the Amendment Area: See attached  What is the adjacent roadway's Level of Service (LOS) grade?  Is the Amendment Area located  Coastal High Hazard Area Redevelopment Area	Address: Phone:	14700 Terminal Blvd., Suite 221, Clearwater, FL 33762 727-453-7830						
Total Acreage of the Amendment Area:  Existing Use(s):  Proposed Use(s):  Parcel Identification #:  Legal Description of the Amendment Area:  What is the adjacent roadway's Level of Service (LOS) grade?  Is the Amendment Area located  18.5 AC  vacant  new airport taxiway to provide access to future aviation uses  part of 34/29/16/00110/000/0023  See attached  C  Coastal High Hazard Area Redevelopment Area	Characteristics of the Subject	ct Property						
Amendment Area:  Existing Use(s):  Proposed Use(s):  Parcel Identification #:  Legal Description of the Amendment Area:  What is the adjacent roadway's Level of Service (LOS) grade?  Is the Amendment Area located  IO.5 AC  vacant  new airport taxiway to provide access to future aviation uses  part of 34/29/16/00110/000/0023  See attached  C  Coastal High Hazard Area   Redevelopment Area	Site Address(s):	13690 Stoneybrook Drive in unincorporated Largo						
Proposed Use(s):  Parcel Identification #:  Legal Description of the Amendment Area:  What is the adjacent roadway's Level of Service (LOS) grade?  Is the Amendment Area located  new airport taxiway to provide access to future aviation uses  part of 34/29/16/00110/000/0023  See attached  C  Coastal High Hazard Area  Redevelopment Area								
Parcel Identification #:  Legal Description of the Amendment Area:  What is the adjacent roadway's Level of Service (LOS) grade?  Is the Amendment Area located  Part of 34/29/16/00110/000/0023  See attached  C  C  C  Coastal High Hazard Area  Redevelopment Area		18.5 AC						
Legal Description of the Amendment Area:  What is the adjacent roadway's Level of Service (LOS) grade?  Is the Amendment Area located  See attached  C	Amendment Area:							
Amendment Area:  What is the adjacent roadway's Level of Service (LOS) grade?  Is the Amendment Area located  C  C C  Redevelopment Area	Amendment Area: Existing Use(s):	vacant						
Level of Service (LOS) grade?  Is the Amendment Area located  Coastal High Hazard Area  Redevelopment Area	Amendment Area: Existing Use(s): Proposed Use(s):	vacant new airport taxiway to provide access to future aviation uses						
	Amendment Area:  Existing Use(s):  Proposed Use(s):  Parcel Identification #:  Legal Description of the	vacant new airport taxiway to provide access to future aviation uses part of 34/29/16/00110/000/0023						
	Amendment Area: Existing Use(s): Proposed Use(s): Parcel Identification #: Legal Description of the Amendment Area: What is the adjacent roadway's	vacant new airport taxiway to provide access to future aviation uses part of 34/29/16/00110/000/0023  See attached						

Page 1 of 3 Rev. 10/1/18

#### **Countywide Plan Map Information**

Current Countywide Plan Map

Category(ies):

**Employment** 

Proposed Countywide Plan Map Category(ies):

Public/Semi-Public

#### Local Future Land Use Plan Map and Zoning Information

Current Local Future Land Use

Plan Map Category(ies):

**Employment** 

Current Local Zoning Designation(s):

E-1, Employment

Proposed Local Future Land Use Plan Map Category(ies):

Transportation/Utility

Proposed Local Zoning

Designation(s):

P.C. Airport

#### **Application Checklist**

The following MUST be furnished with this application: (incomplete applications will not be accepted)

- A complete application form;
- an ordinance being considered by your governing body;
- a map or map series depicting the future land use categories of the subject property and surrounding area, and any other pertinent information. [Countywide Rules, 6.1.4.2];
  - a local government staff report;
  - an electronic copy of the GIS shape file(s) for the amendment area;
- \_\_\_\_ if applicable, a copy of the development agreement approved by the legislative body and executed by the property owner and any other private party(ies) to the agreement; and
  - if applicable, the jurisdictional determination line for environmentally sensitive areas.

Additional requirements for Tier II and III amendments to the AC or MMC category:

- A pre-application meeting with Forward Pinellas staff;
- identification of the current or proposed FLUM categories and/or character districts within the AC or MMC category, their acreages, and their associated maximum densities/intensities;
- \_\_\_\_ a copy of the implementing regulations applicable to the AC or MMC category (e.g., special area plan, corridor plan, comprehensive policies, land development regulations);
- a written description of how each of the Planning and Urban Design Principles described in the Countywide Plan Strategies, Land Use Goal 16.0, are addressed within the AC or MMC category [Countywide Rules, 6.1.4.3];
  - a transportation impact analysis [Countywide Rules, 6.5.3.1.2]; and
- for Tier III amendments, in addition to all of the above requirements, applicants must submit a justification narrative demonstrating that the proposed density/intensity standards are appropriate for the subject area despite not meeting the applicable locational requirements, due to changed conditions or other unique factors. [Countywide Rules, Section 6.1.4.4]

Page 2 of 3 Rev. 10/1/18

#### **Local Action Dates**

Date local ordinance was considered at public hearing and authorized by an affirmative vote of the governing body for transmittal of, and concurrence with, the local government future land use plan map amendment.

#### June 13, 2023

If the local government chooses to submit a development agreement in support of this application, provide the date the agreement was approved at a public hearing by the legislative body. Any development agreement submitted as part of an application for Countywide Plan Map amendment may become a condition of approval of the amendment and will be subject to the provisions of Section 6.1.6 of the Countywide Rules.

#### N/A

Disclosure of Interest Statem	ent entered
Do any other persons have any ownership interest in the subject property?	No
If so, provide the name and address of the person(s):	
If so, is the interest contingent or absolute?	
If so, what specific interest is held?	
Does a contract exist for the sale of the subject property?	NO
If so, is the contract contingent or absolute?	
If so, provide the names of all parties to the contract:	
Are there any options to purchase the subject property?	No
If so, provide the names of all parties to the option:	
Please provide any other pertinent information which the applicant may wish to submit pertaining to the requested plan map amendment:	

Page 3 of 3 Rev. 10/1/18

#### ORDINANCE NO. 23- 13

AN ORDINANCE AMENDING THE COUNTYWIDE PLAN MAP OF PINELLAS COUNTY, FLORIDA, BY ACTION ON CASE NUMBER CW INITIATED BY**PINELLAS** 23-07 COUNTY AND TRANSMITTED TO THE BOARD OF COUNTY COMMISSIONERS ITS CAPACITY AS THE COUNTYWIDE PLANNING AUTHORITY IN ACCORDANCE WITH THE SPECIAL ACT; PROVIDING FOR AMENDMENT TO THE PLAN; PROVIDING FOR SEVERABILITY; PROVIDING FOR FILING OF THE ORDINANCE; AND PROVIDING FOR AN EFFECTIVE DATE

WHEREAS, a proposed amendment to the Countywide Plan Map, which is an element of the Countywide Plan of Pinellas County, Florida, has been presented at a public hearing to the Board of County Commissioners in its capacity as the Countywide Planning Authority; and

WHEREAS, notices of public hearings have been accomplished as required by Chapter 2012-245, Laws of Florida; and

WHEREAS, procedures of the Special Act and County Charter have been followed concerning Forward Pinellas, in its role as the Pinellas Planning Council, and the Countywide Planning Authority, for the proposed amendment to the Countywide Plan; and

WHEREAS, Pinellas County initiated a proposed amendment which was considered at a public hearing by Forward Pinellas, in its role as the Pinellas Planning Council, on July 12, 2023 with recommendations made by Forward Pinellas that are documented in the reports filed of record; and

WHEREAS, the Board of County Commissioners in its capacity as the Countywide Planning Authority has conducted a public hearing and taken action as documented herein.

NOW, THEREFORE, BE IT ORDAINED by the Board of County Commissioners of Pinellas County, Florida, in its capacity as the Countywide Planning Authority, in regular meeting duly assembled on August 1, 2023 as follows:

#### Section 1. <u>Amending the Countywide Plan Map</u>

The Countywide Plan Map for Pinellas County adopted in Section 2 of Ordinance 15-30, as amended, is amended to reflect the changes adopted as follows:

#CW 23-07: 18.5 acres m.o.l., located at 13690 Stoneybrook Drive. From Employment (E), Target Employment Center (TEC) and No Designation to Public/Semi-Public (P/SP) and Target Employment Center (TEC).

Section 2. <u>Severability.</u> If any Section, Subsection, sentence, clause, phrase, or provision of this Ordinance is for any reason held invalid or unconstitutional by a Court of Competent Jurisdiction, such holding shall not be construed to render the remaining provisions of this Ordinance invalid or unconstitutional.

Section 3. <u>Filing of Ordinance; Effective Date.</u> A certified copy of this ordinance shall be filed with the Secretary of State with the Ordinance and reports of record to be filed with the Clerk of the Circuit Court. This Ordinance shall take effect upon filing with the Department of State.

APPROVED AS TO FORM



#### **Pinellas County**

#### Master

File Number: 23-1047A

File ID: 23-1047A

Type: Zoning / Land Use and

Status: Public Hearing

Related Item

Version: 1

Agenda Section: Department: Countywide

Planning Authority

File Created: 06/27/2023

Subject:

**Final Action:** 

Title: Case No. CW 23-07 - Pinellas County

Countywide Plan Map amendment from Employment, Target Employment Center and No Designation to Public/Semi-Public and Target Employment Center, regarding 18.5 acres more or less, located at 13690 Stoneybrook

Drive.

Internal Notes:

Sponsors:

**Enactment Date:** 

Attachments: Adopted ORD 23-13, AATF - Ordinance CW 23-07

**Enactment Number:** 

Pinellas County, Case Maps, Forward Pinellas Staff

Analysis, Draft PAC Minutes,

Countywide-Plan-Amendment-Application\_FLU-23-02, CPA Case CW 23-07 Pinellas County Presentation, Electronic Affidavit of Publication, Affidavit of

Publication

Drafter: Tina Jablon

REF#:

**Hearing Date:** 

**Effective Date:** 

Related Files:

#### History of Legislative File

Ver- sion:	Acting Body:	Date:	Action:	Sent To:	Due Date:	Return Date:	Result:
1	Board of County	08/01/2023	approved				Pass
	Commissioners Action Text:	A motion was made by \	lian Chair Da	tora accorded by Commissions	or Coatt that the item	ho	
	ACTION TEXT.	A motion was made by Vice-Chair Peters, seconded by Commissioner Scott, that the item be approved. The motion carried by the following vote:					
		approved. The motion carried by the following vote.					
		Aye		Long, Vice-Chair Peters, Comn			

Commissioner Scott

#### ROLL CALL - 9:33 A.M.

INVOCATION by Father Omar Reyes, St. Albans Epispocal Church, St. Pete Beach.

#### PLEDGE OF ALLEGIANCE

#### PRESENTATIONS AND AWARDS

- **1.** Purple Heart Day Proclamation:
  - Marc McCabe, Bureau Chief / Chief Service Officer, Vietnam Veterans of America
  - Reggie Fujimoto, Director, Pinellas County Veterans Services

#### CITIZENS TO BE HEARD

2. Citizens To Be Heard - Public Comment.

David Ballard Geddis, Jr., Palm Harbor Mack Johnson, Largo Fred Vanore, Seminole (submitted document) Greg Pound, Largo

#### **PUBLIC HEARINGS**

AUTHORITIES, BOARDS, CONSTITUTIONAL OFFICERS AND COUNCILS

#### Countywide Planning Authority

Case No. CW 23-05 - City of Pinellas Park
 Countywide Plan Map amendment from Retail and Services to Employment, regarding 12.9 acres more or less, located at 10601 U.S. Highway 19 North.

#### **APPROVED**

Case No. CW 23-06 - City of Tarpon Springs
 Countywide Plan Map amendment from Residential Medium to Public/Semi-Public, regarding
 1.06 acres more or less, located at 200 Dixie Highway.

#### **APPROVED**

5. Case No. CW 23-07 - Pinellas County

Countywide Plan Map amendment from Employment, Target Employment Center and No Designation to Public/Semi-Public and Target Employment Center, regarding 18.5 acres more or less, located at 13690 Stoneybrook Drive.

#### **APPROVED**